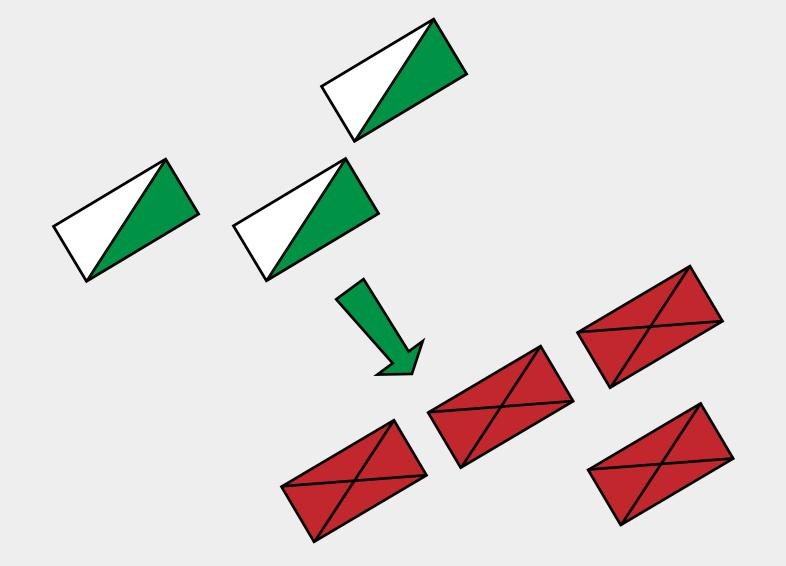
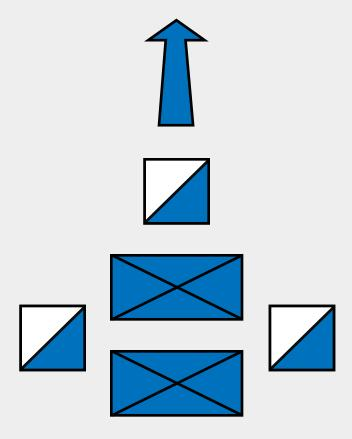


Maps of the Minas Tirith Campaign

Troop Movements and Tactical Decisions in *The Lord of the Rings*



By M. C. Brennan



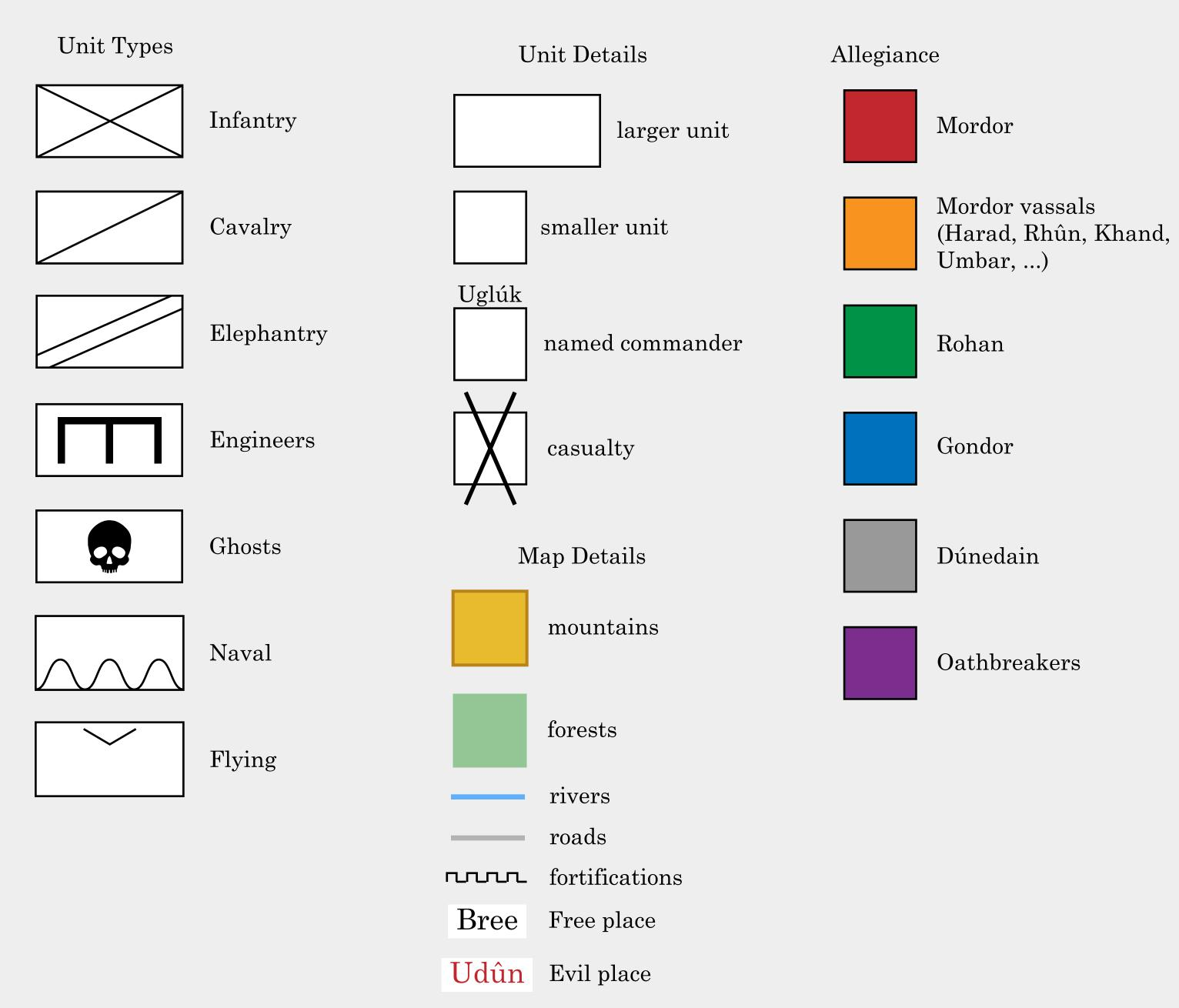
Introduction

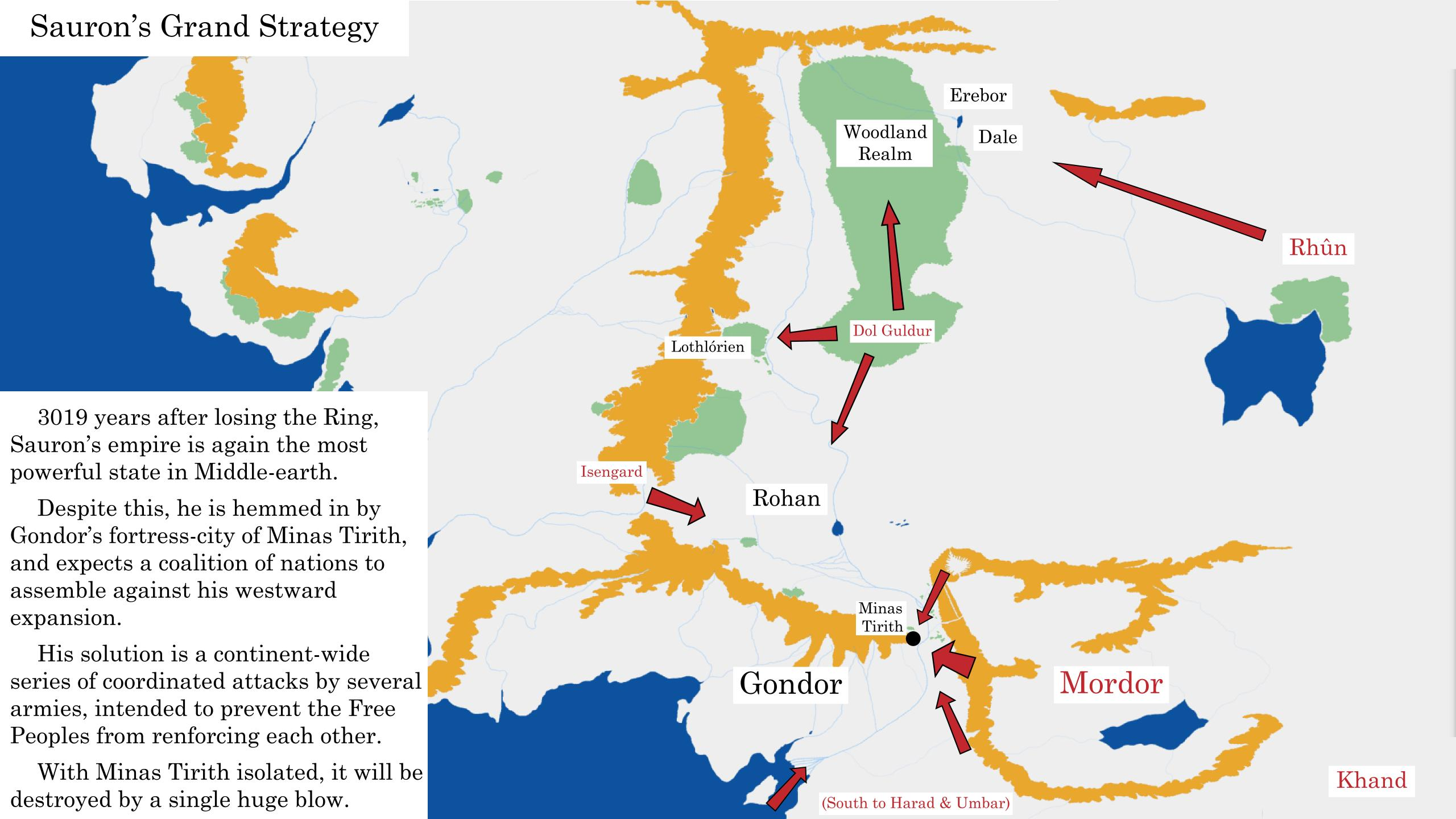
Granular descriptions of tactics, personnel, and other such trivia are at cross-puropses with the literary intent of *The Lord of the Rings*. A good demonstration of this might be to imagine what "casualty statistics" look like, and then read the *Song of the Mounds of Mundburg*, which is (among other things) Tolkien's version of that concept.

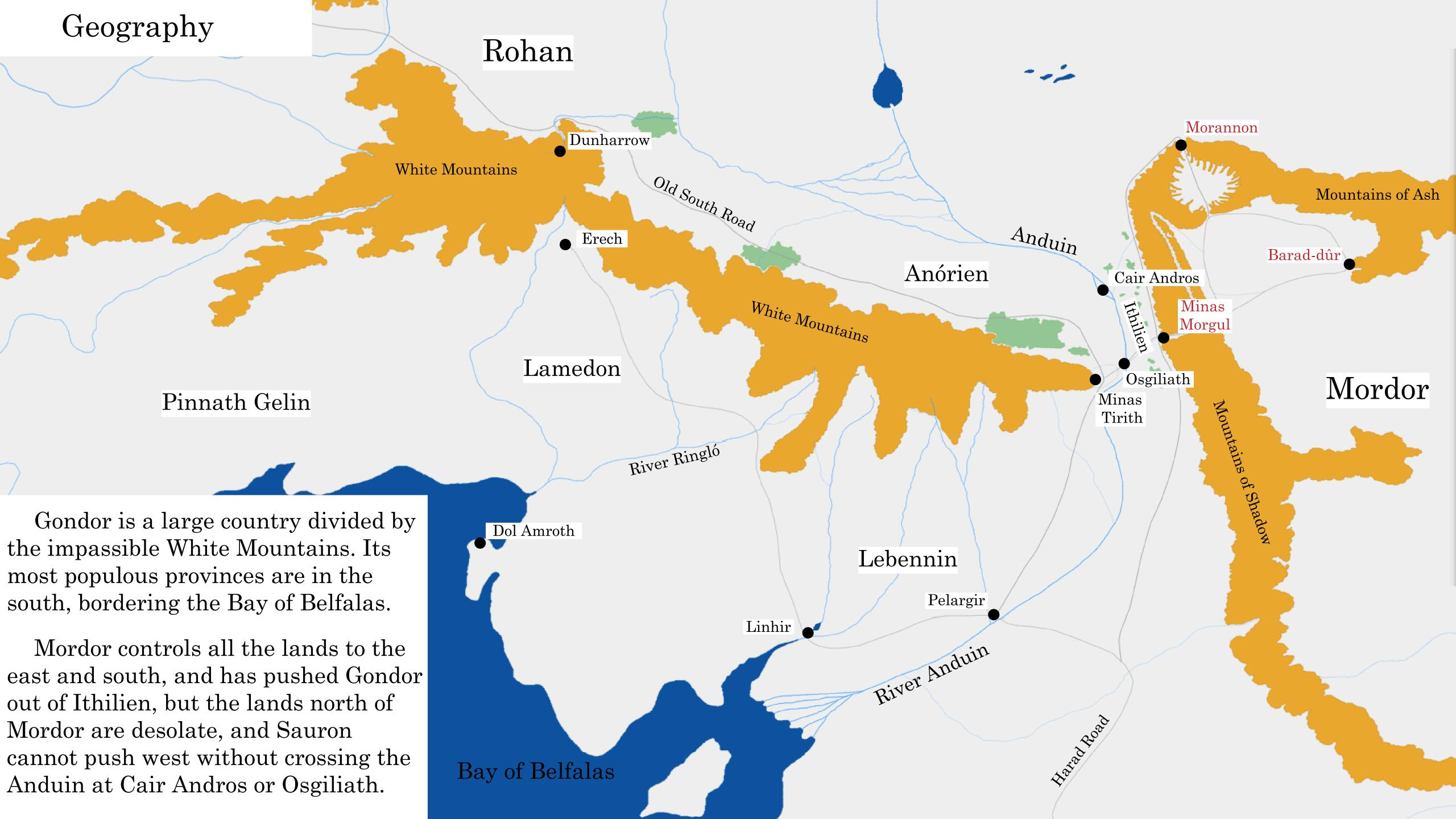
This is my excuse for fudging some details (the location of the crossroads), guessing at others (the numbers of soldiers), and omitting some entirely (the Morgul horsemen).

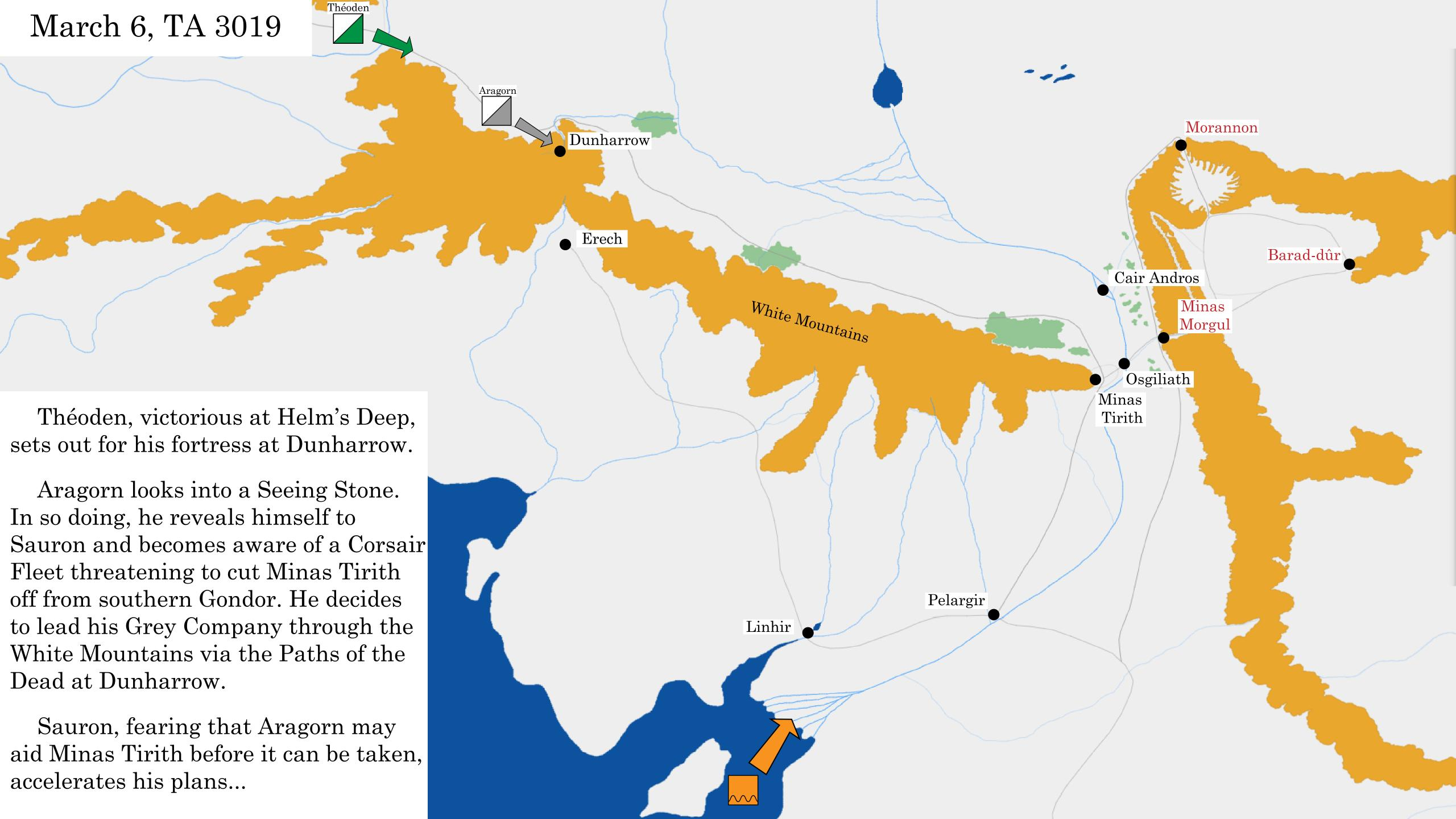
Also, there are no scale bars. Minas Tirith is about 20 miles away from Osgiliath, if you really must know.

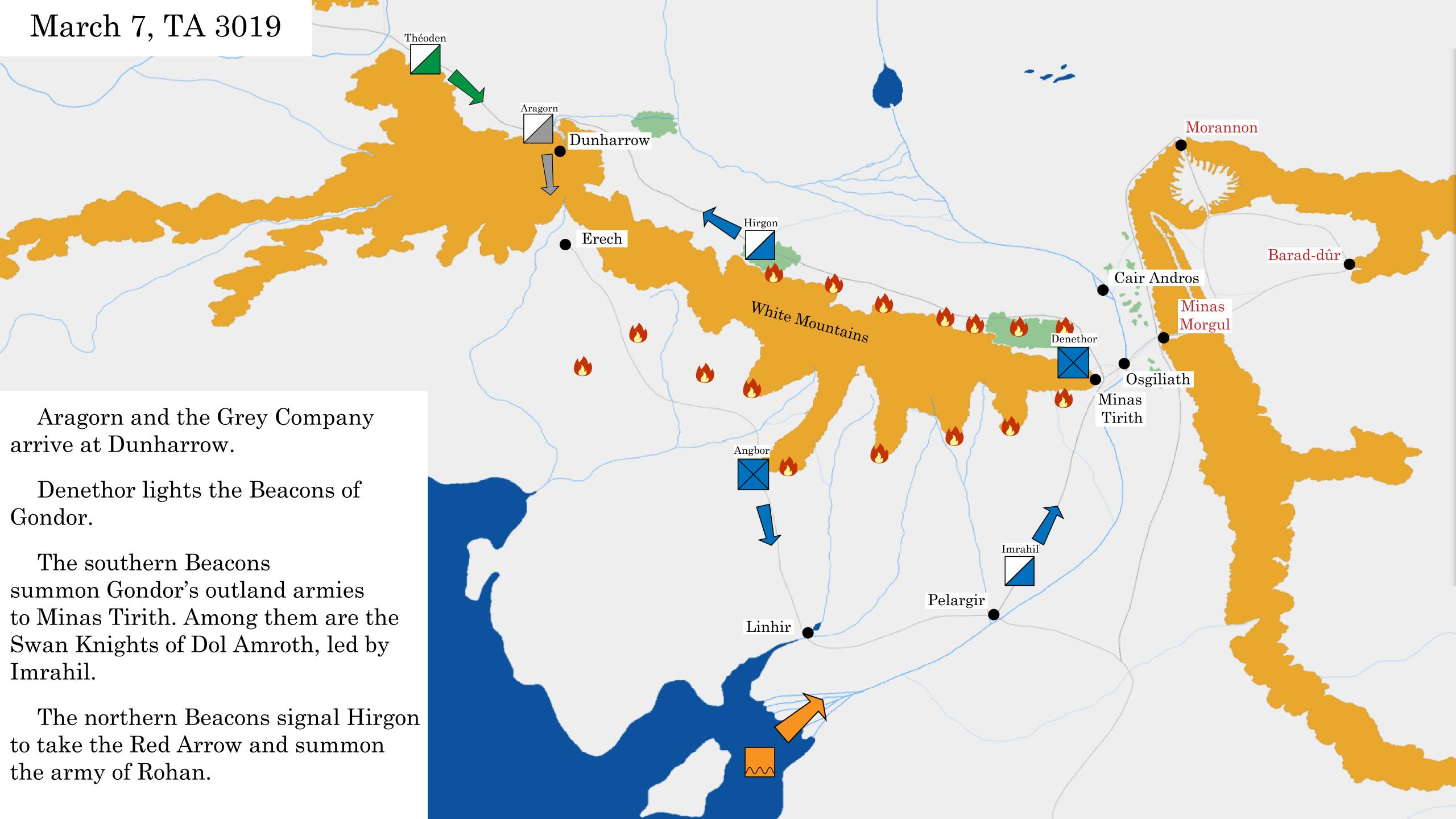
Also, I didn't make most of the maps.

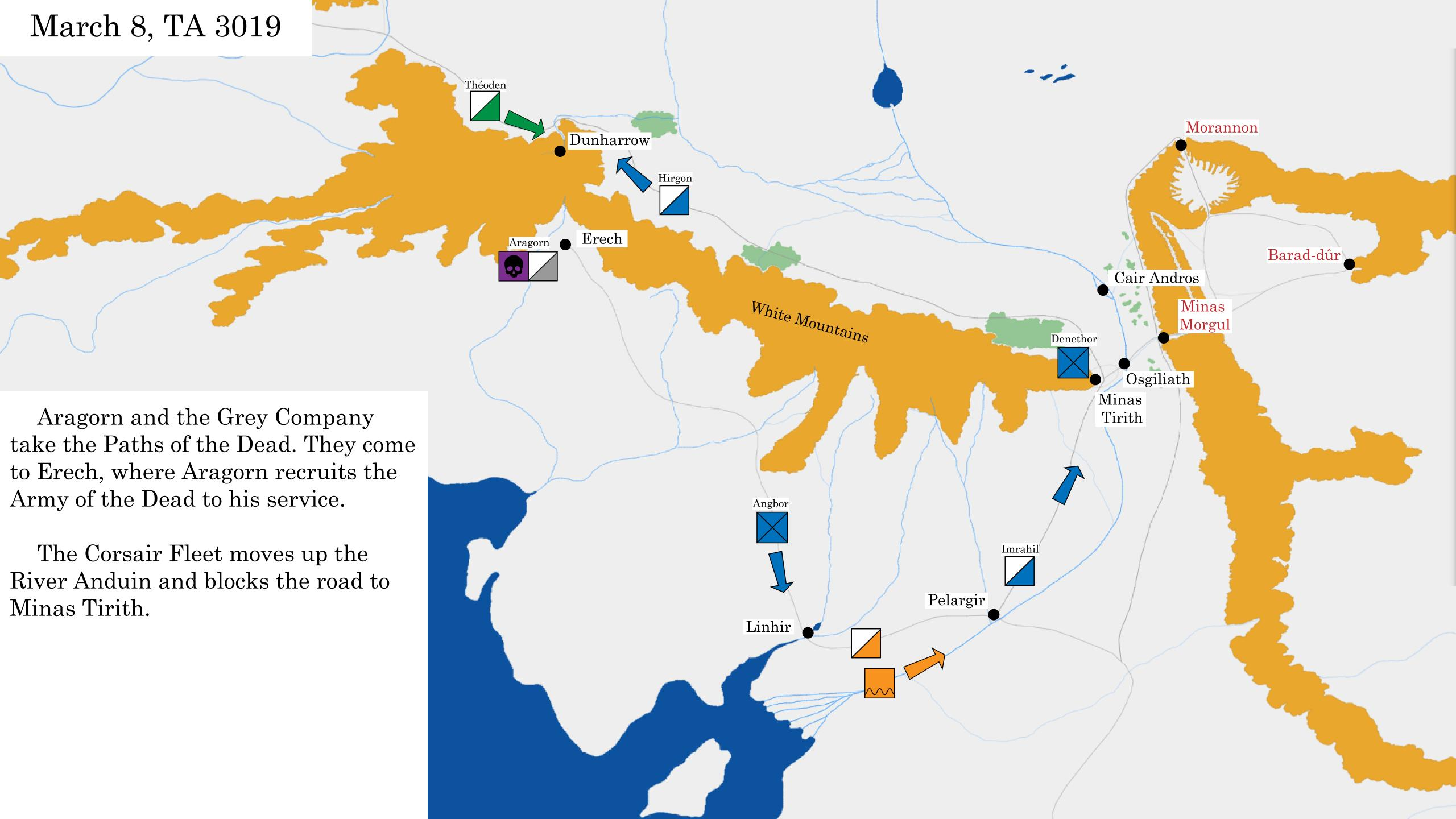


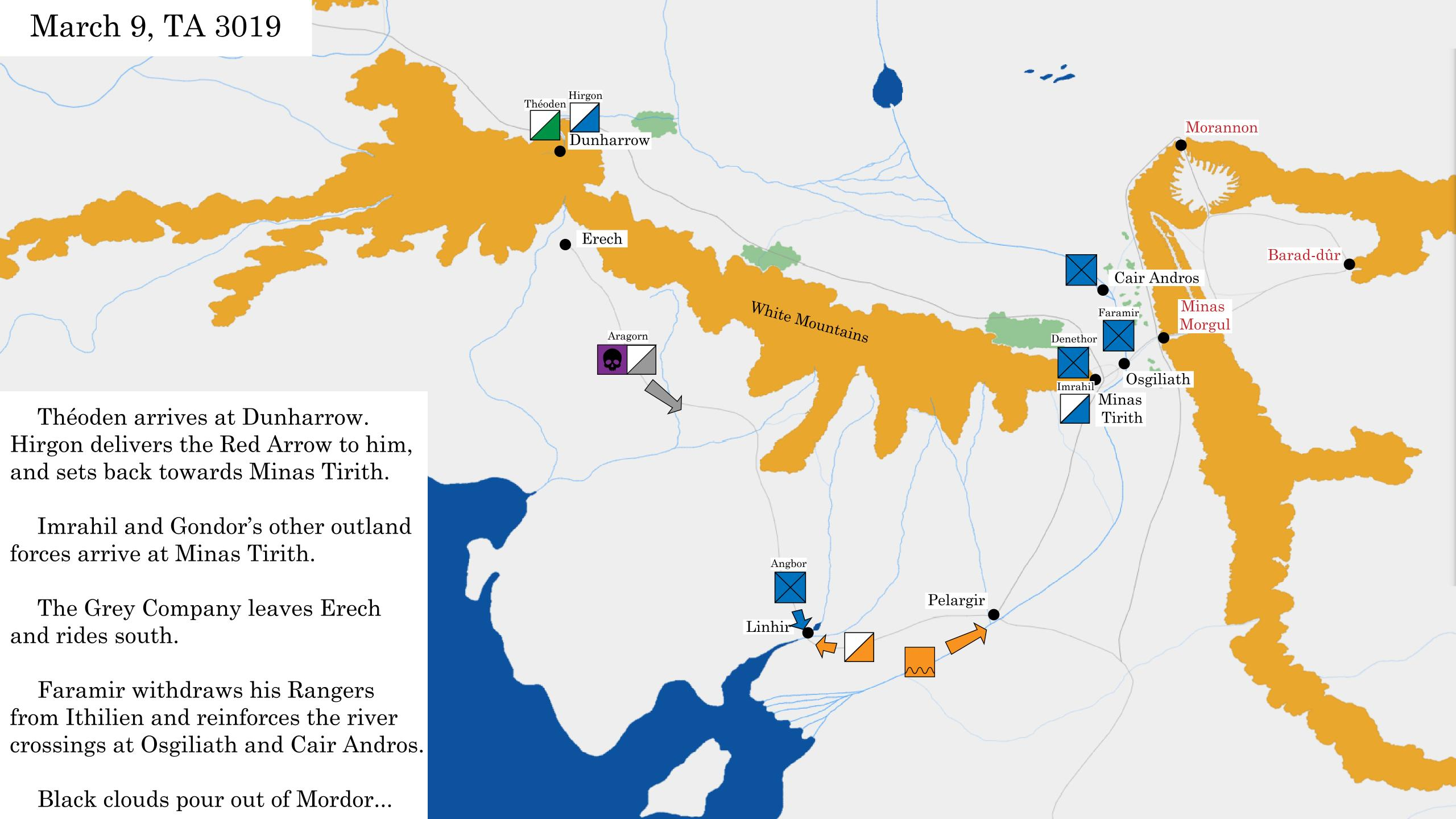


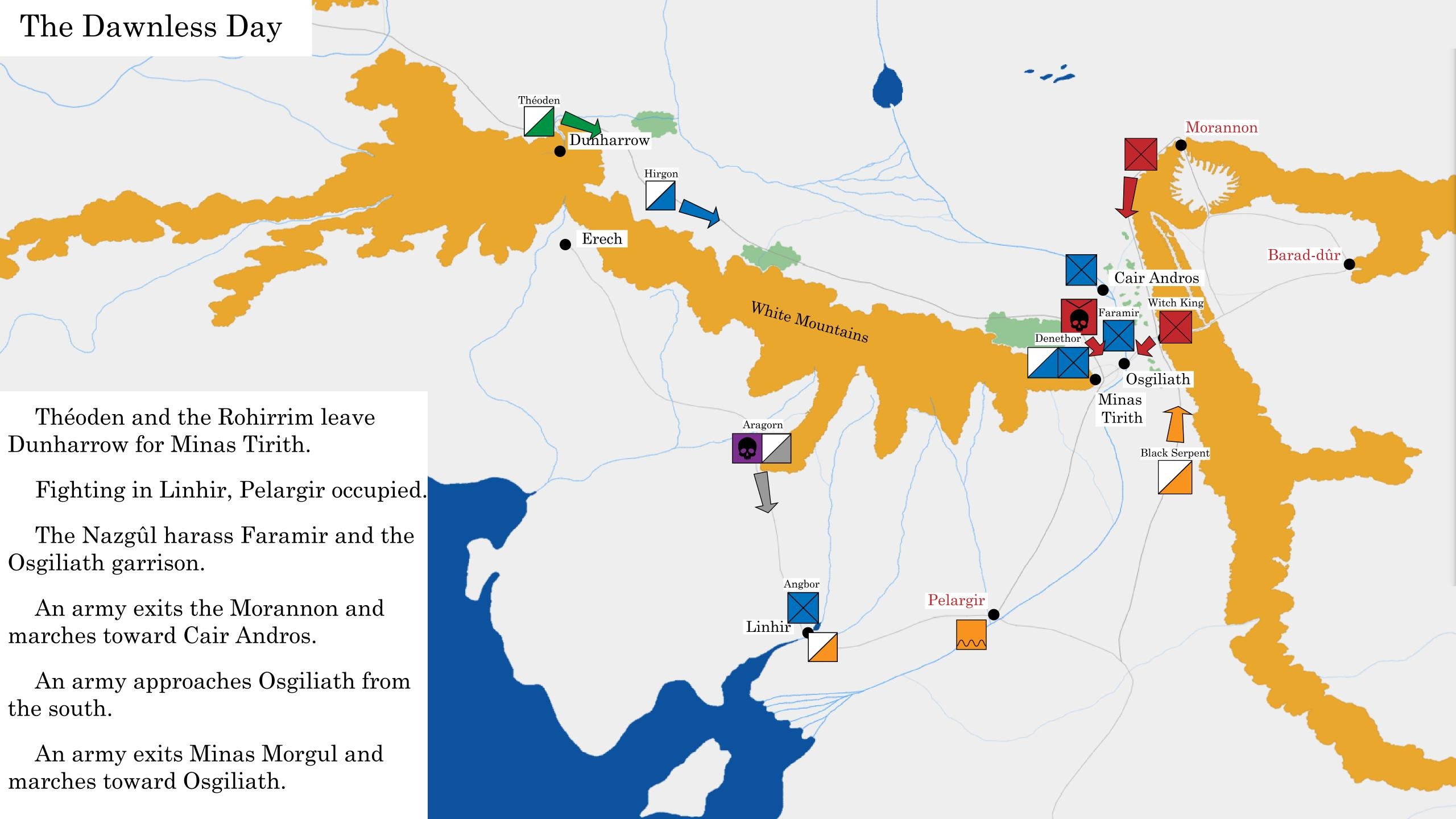




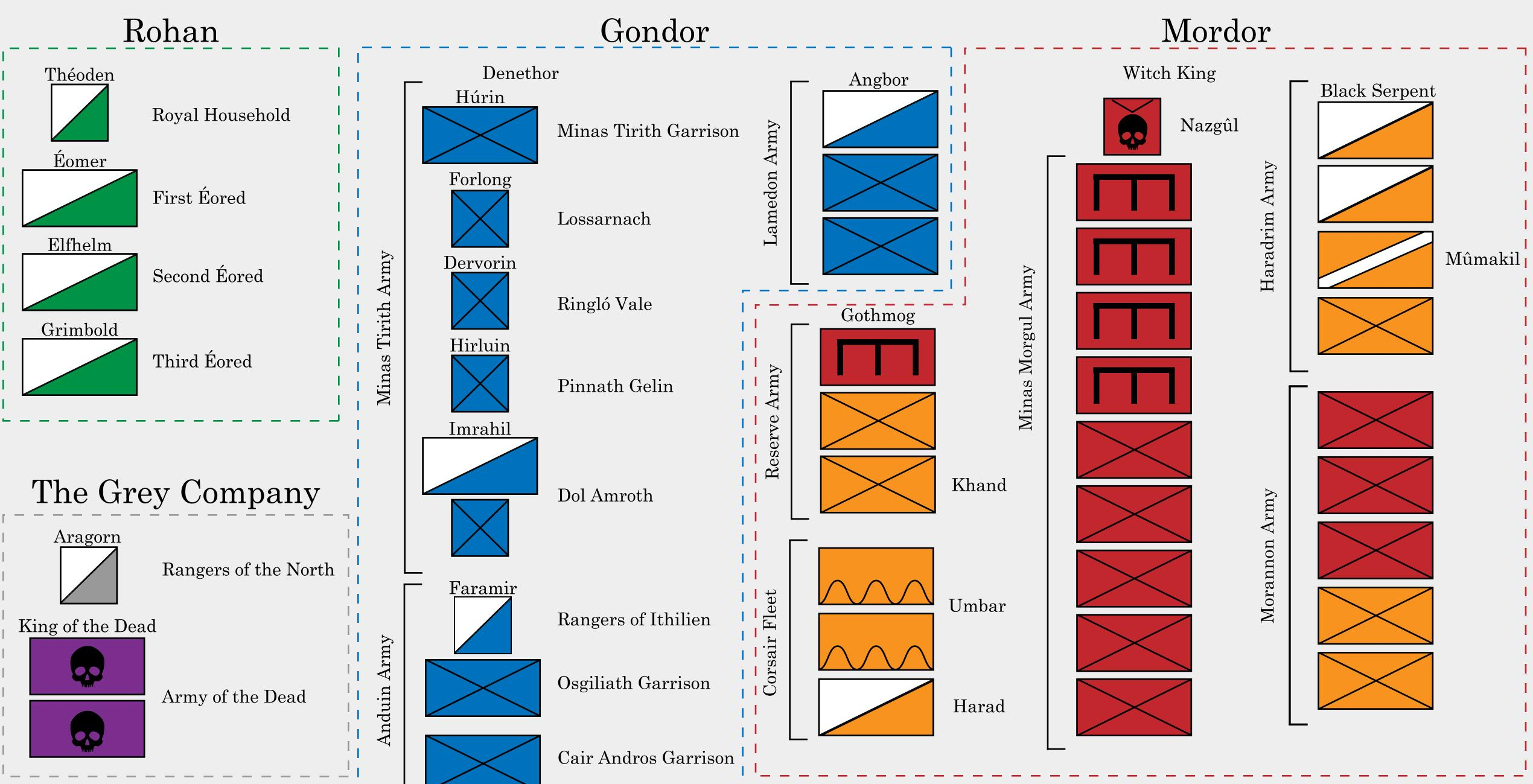


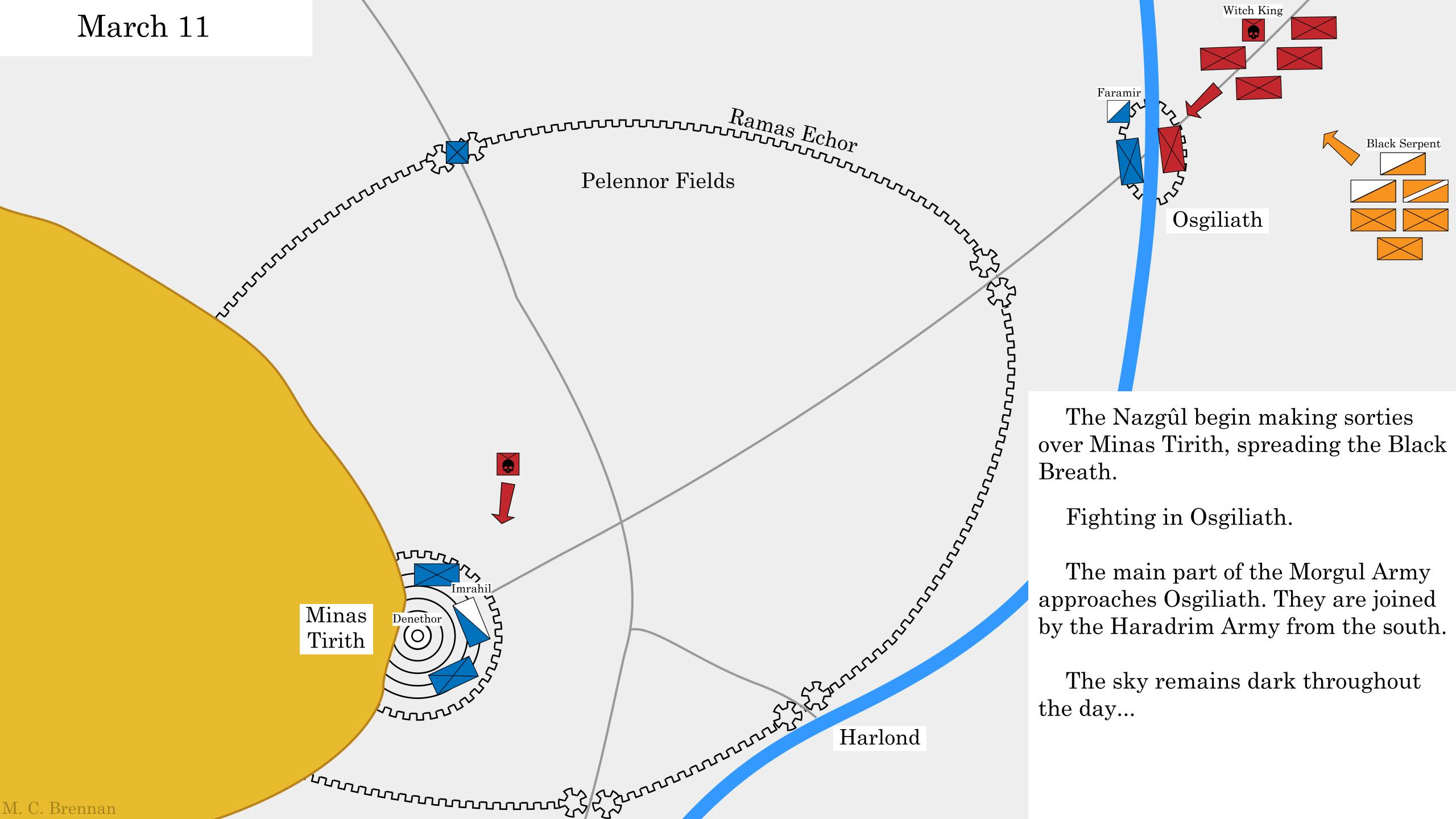


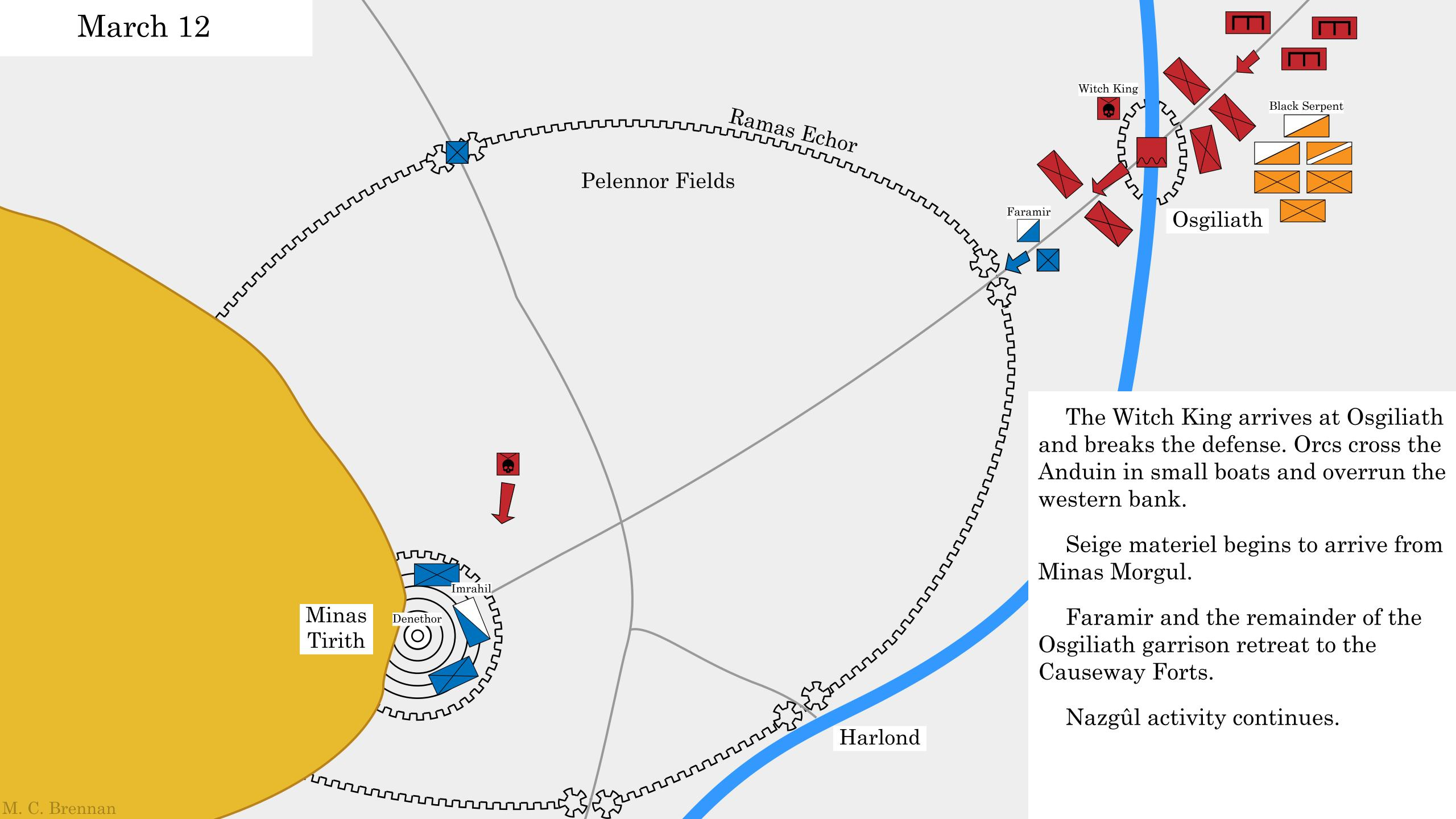


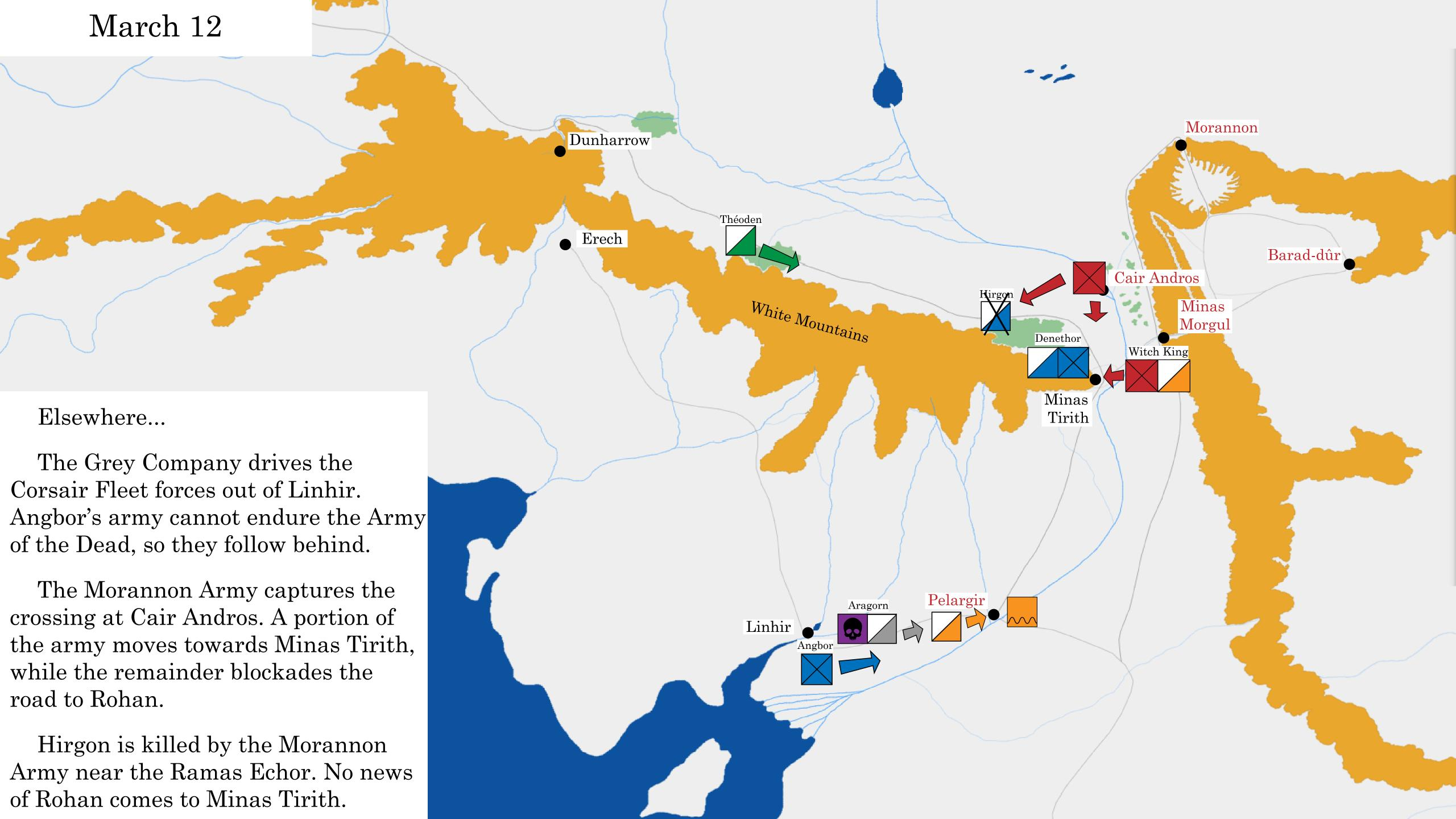


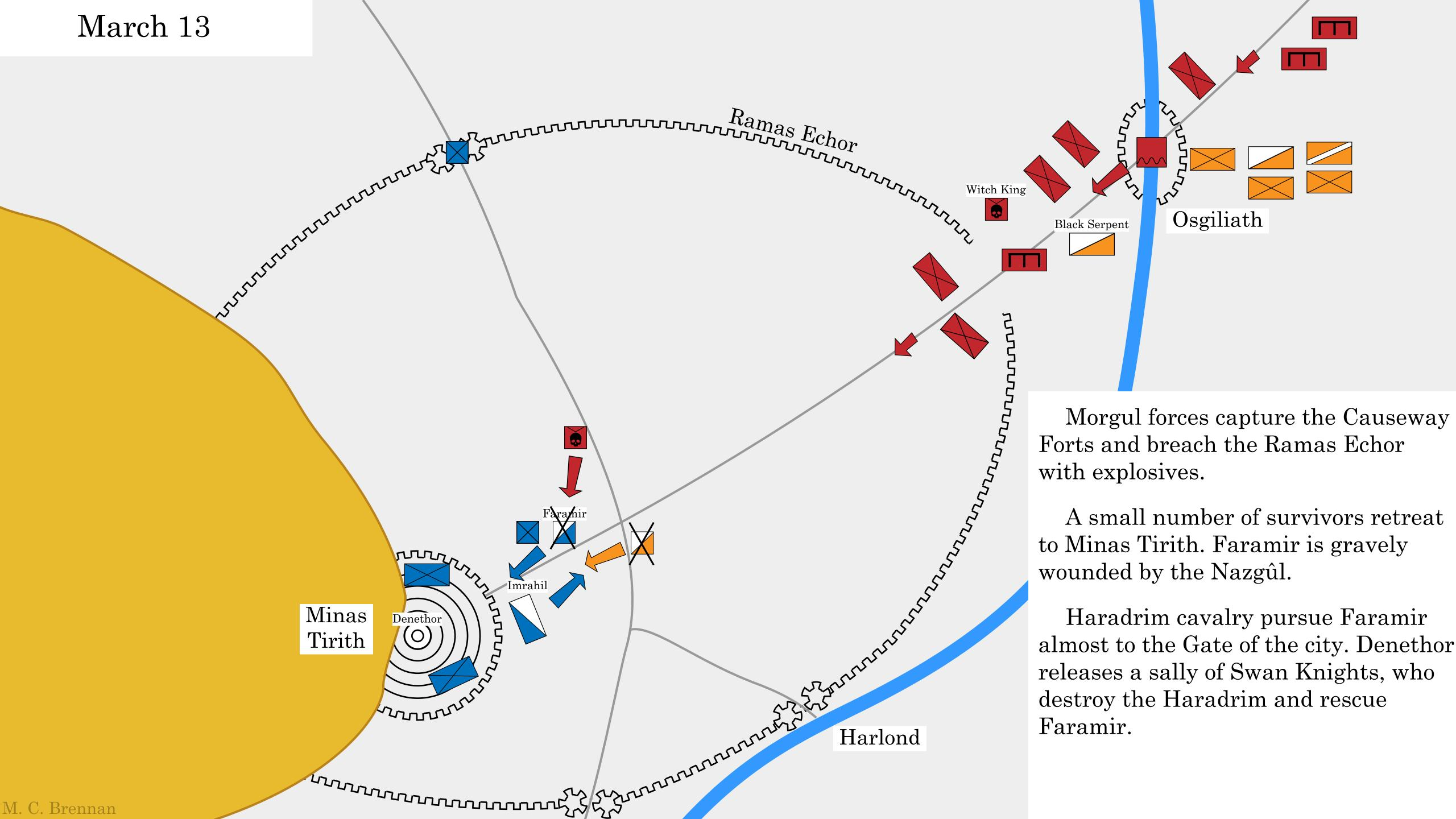
Dispositions on March 10, TA 3019

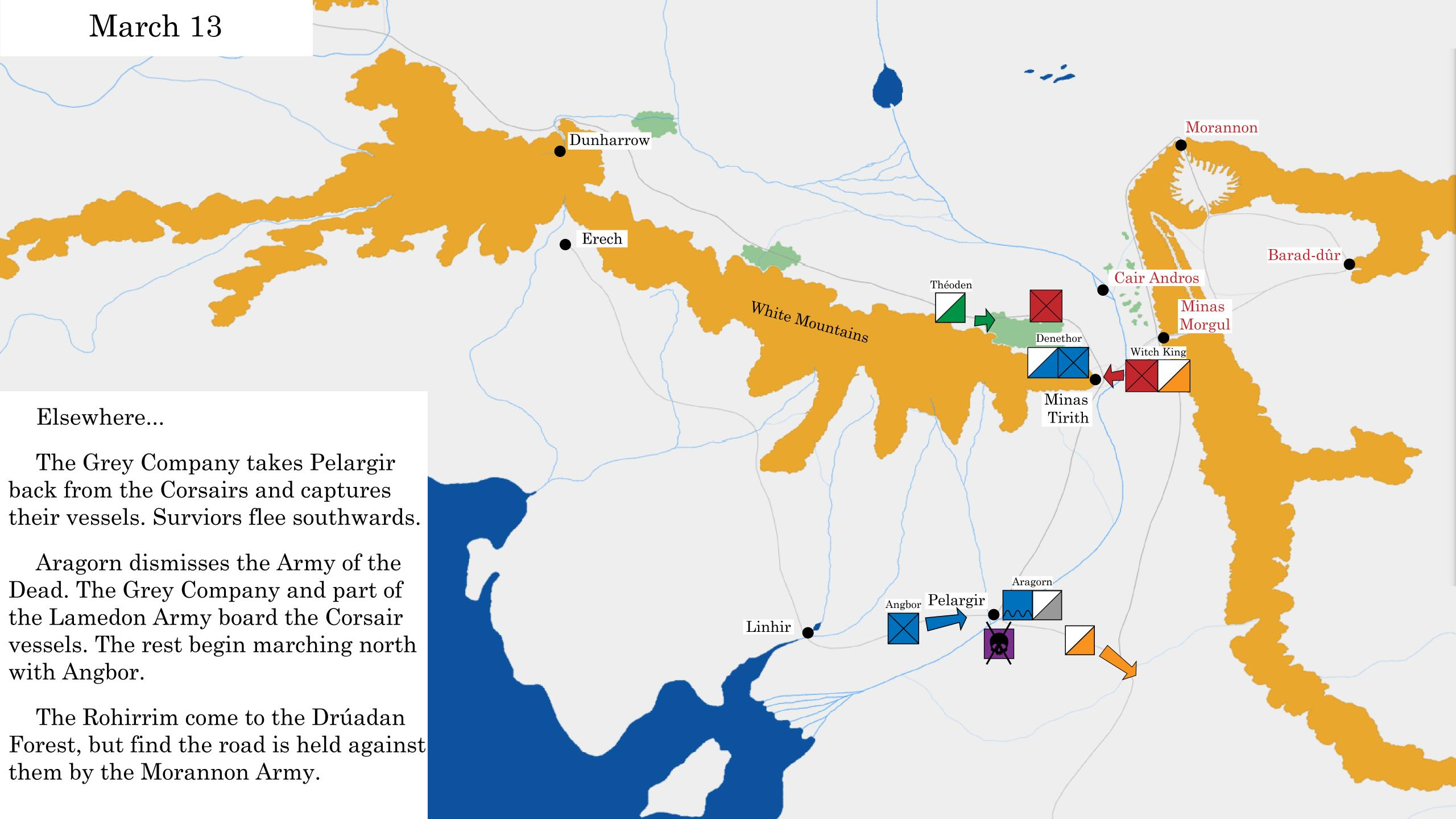


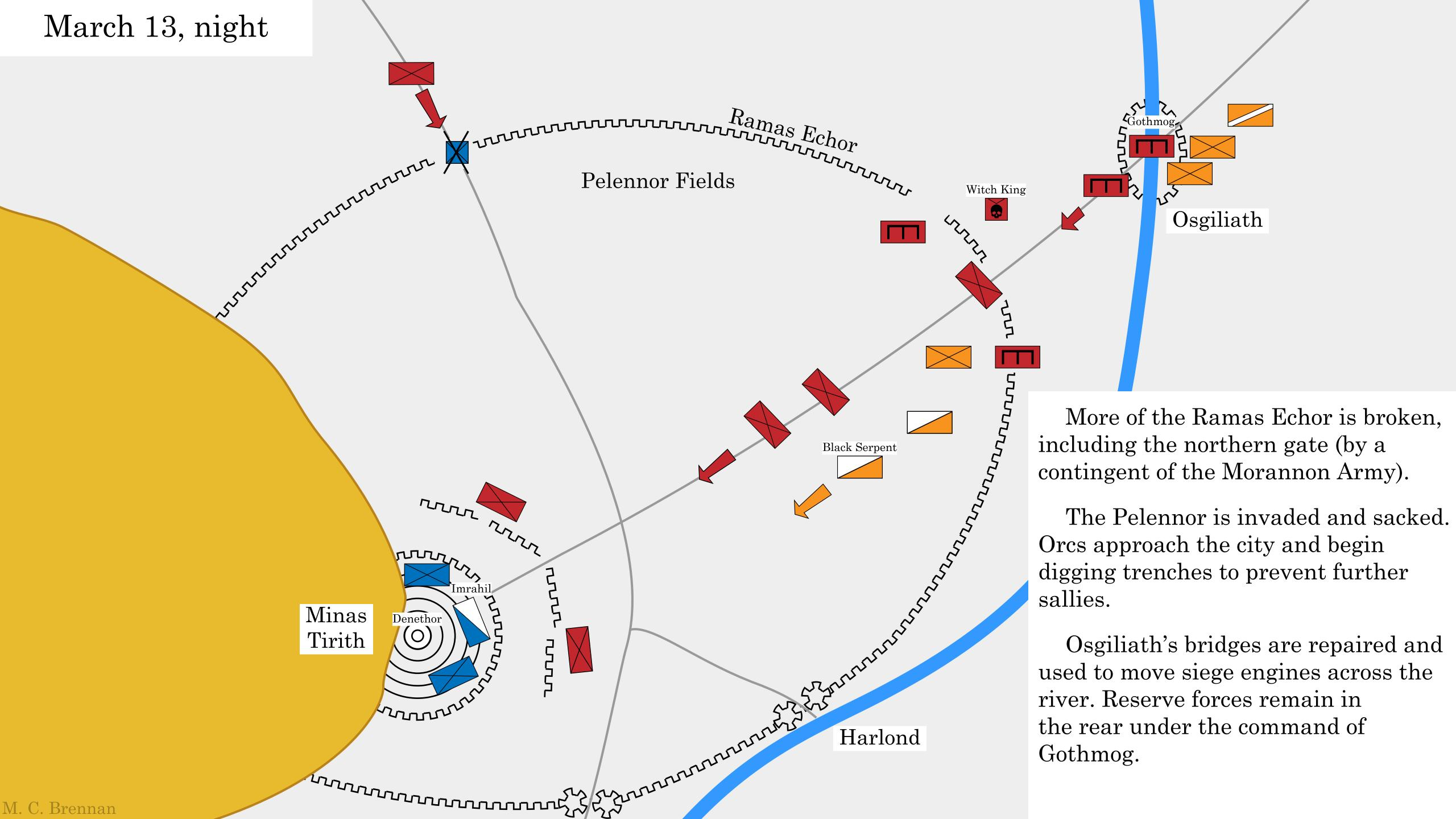


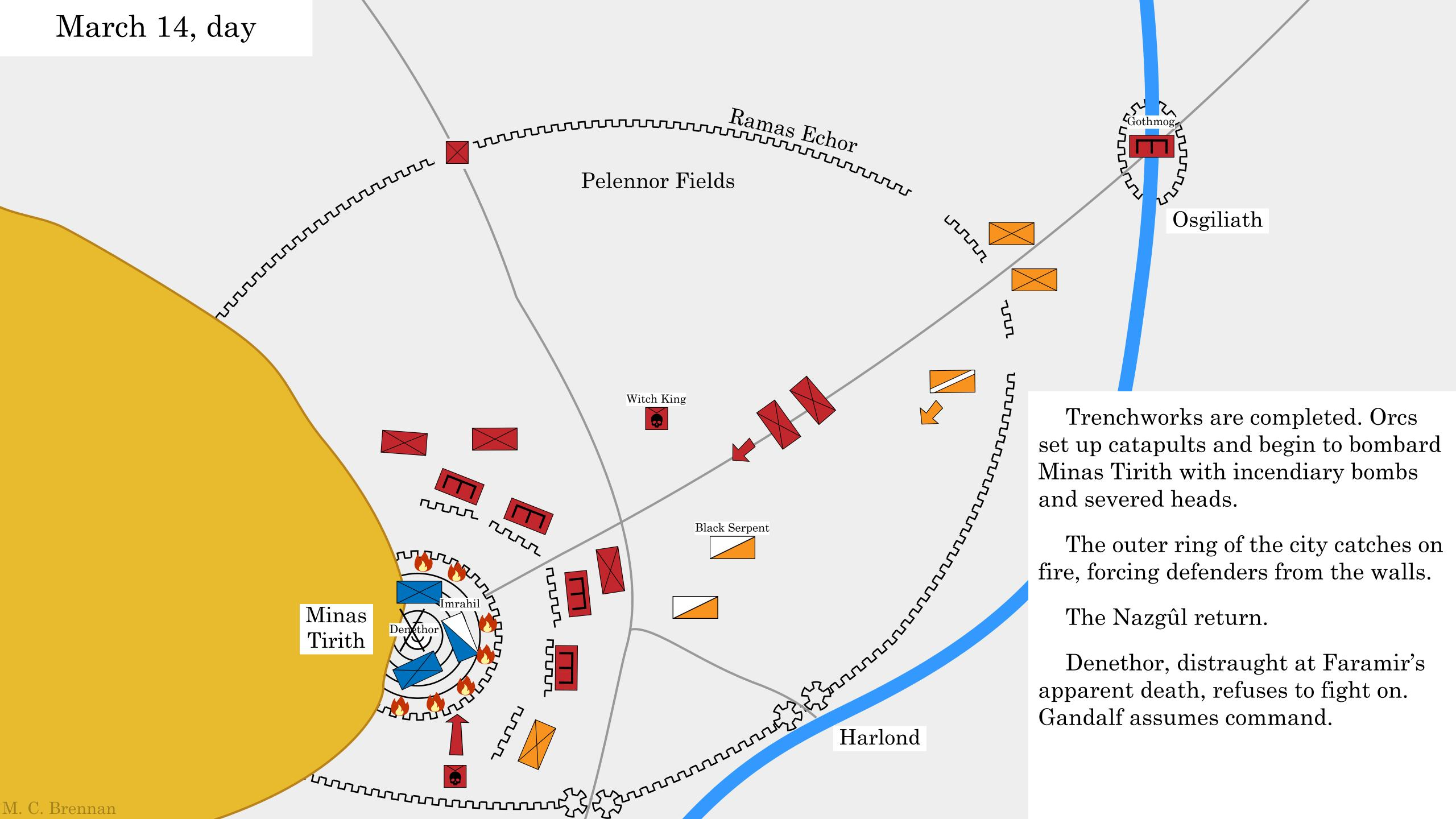


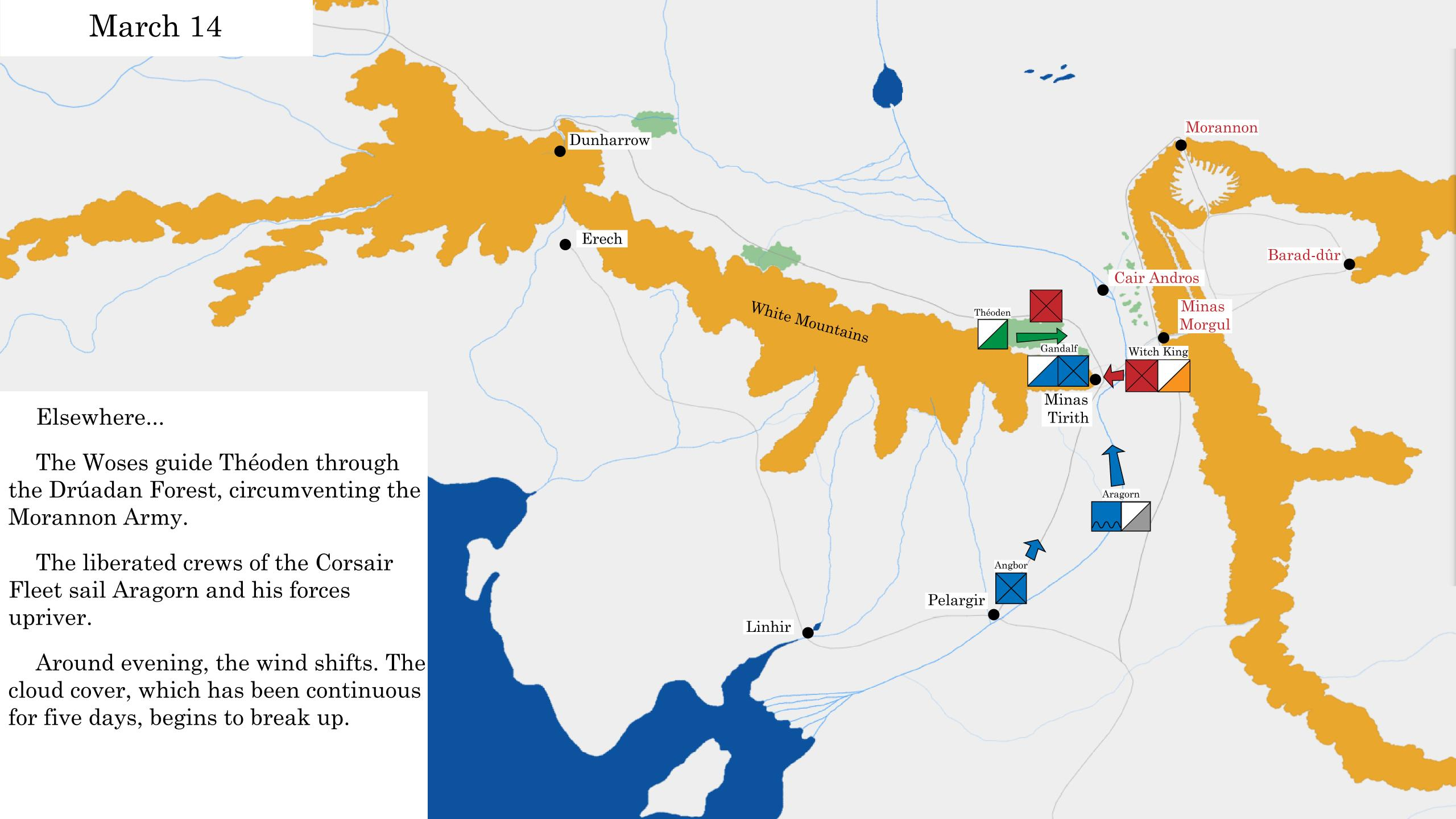


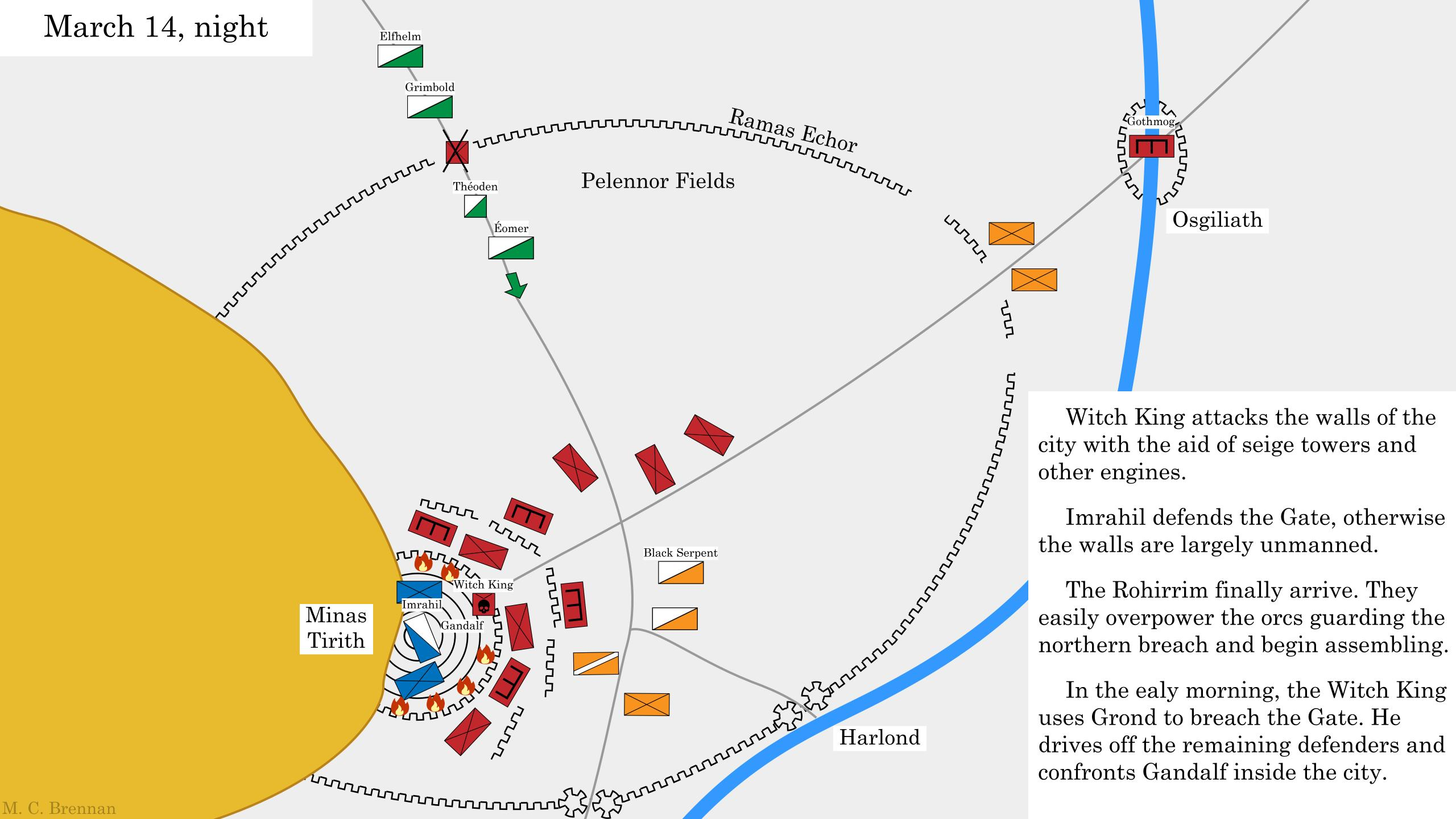


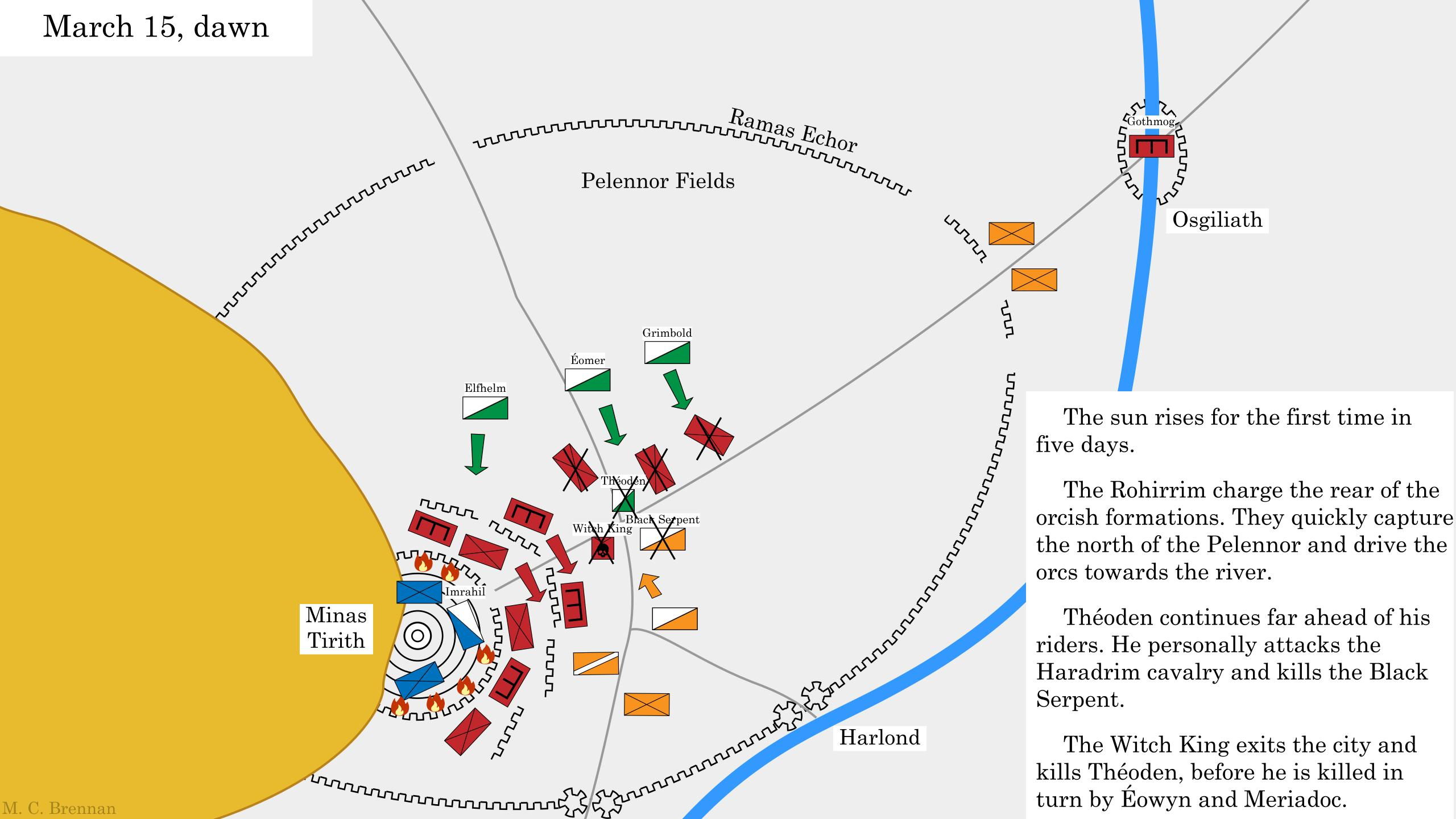


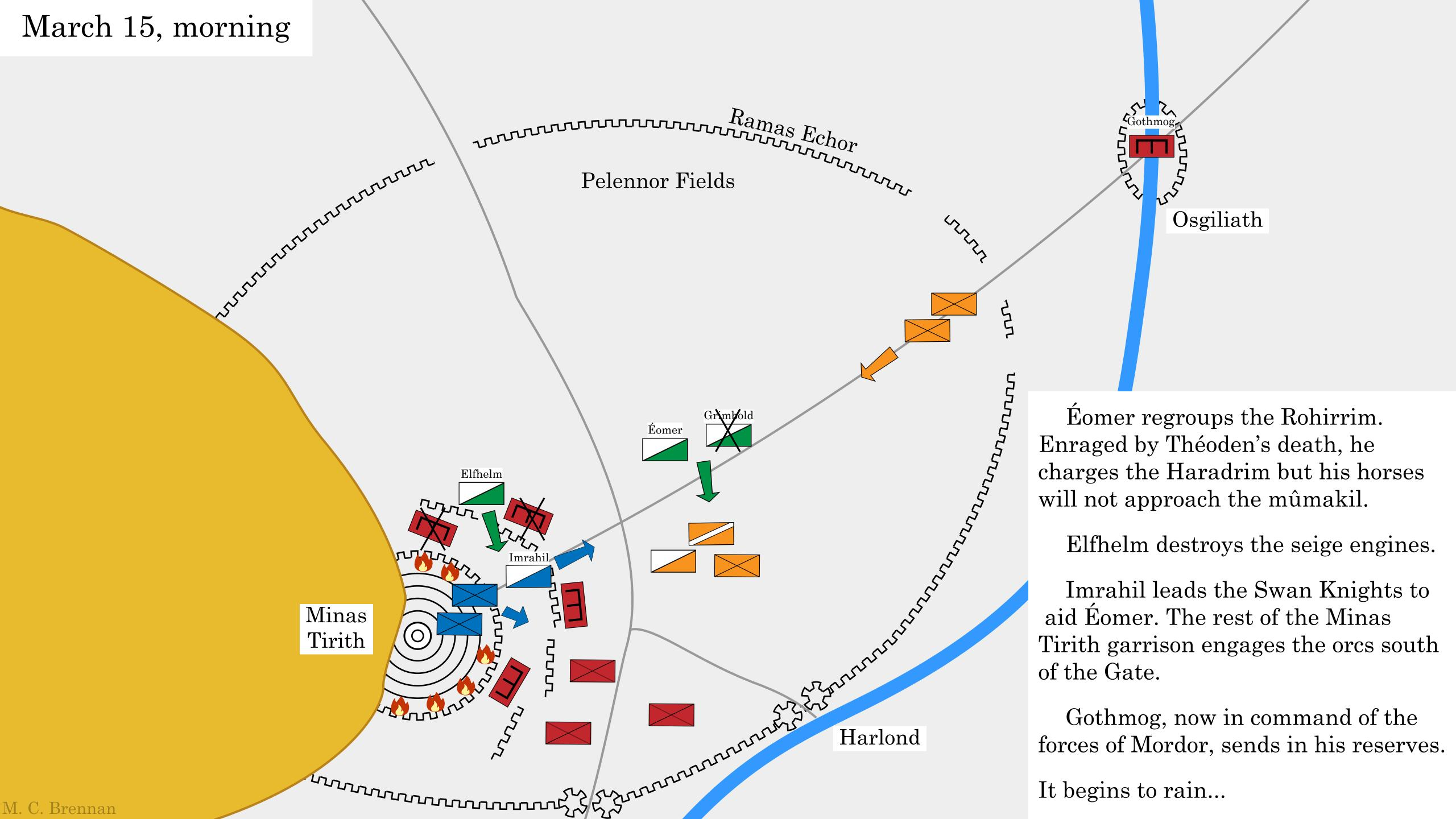


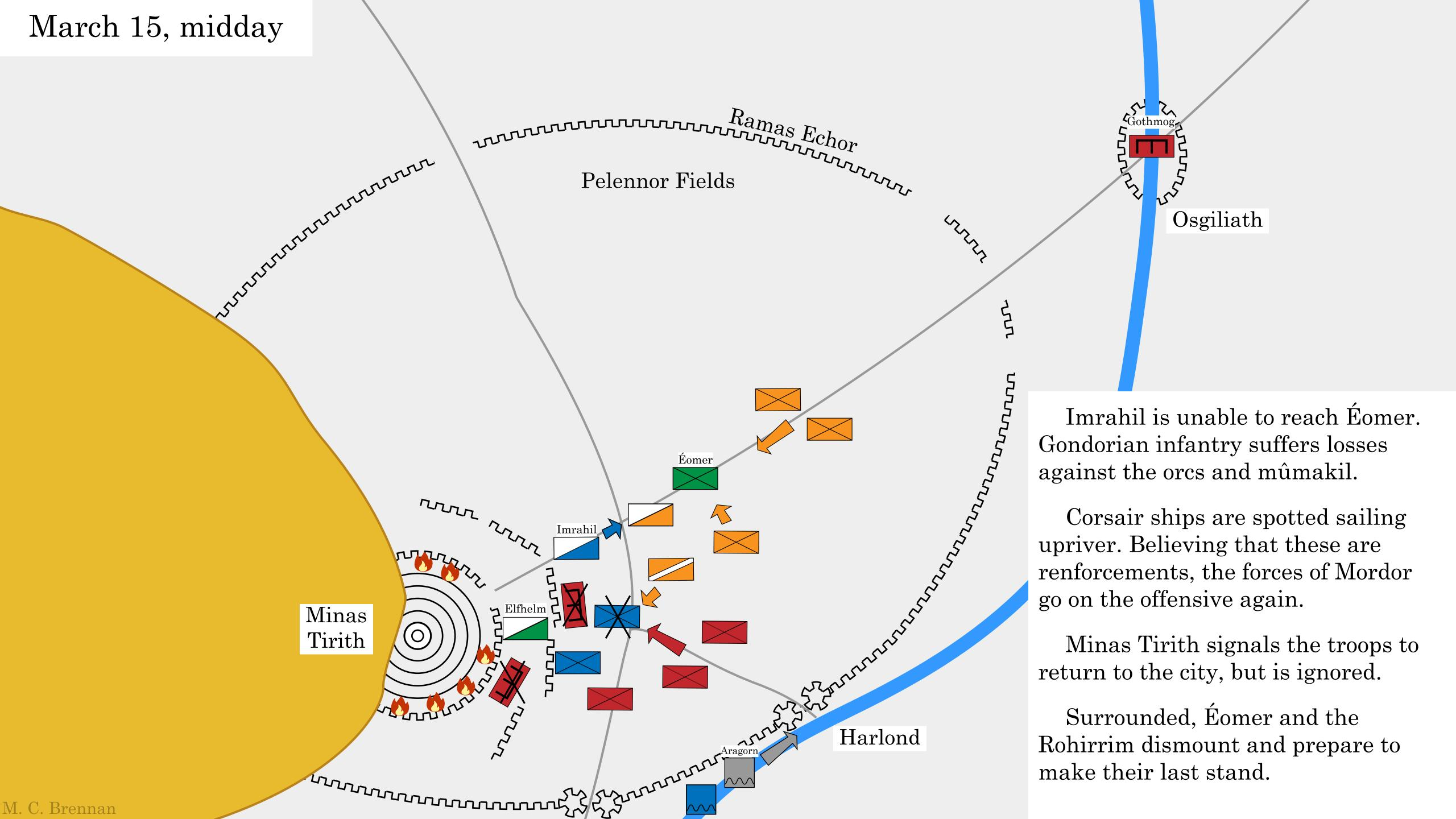


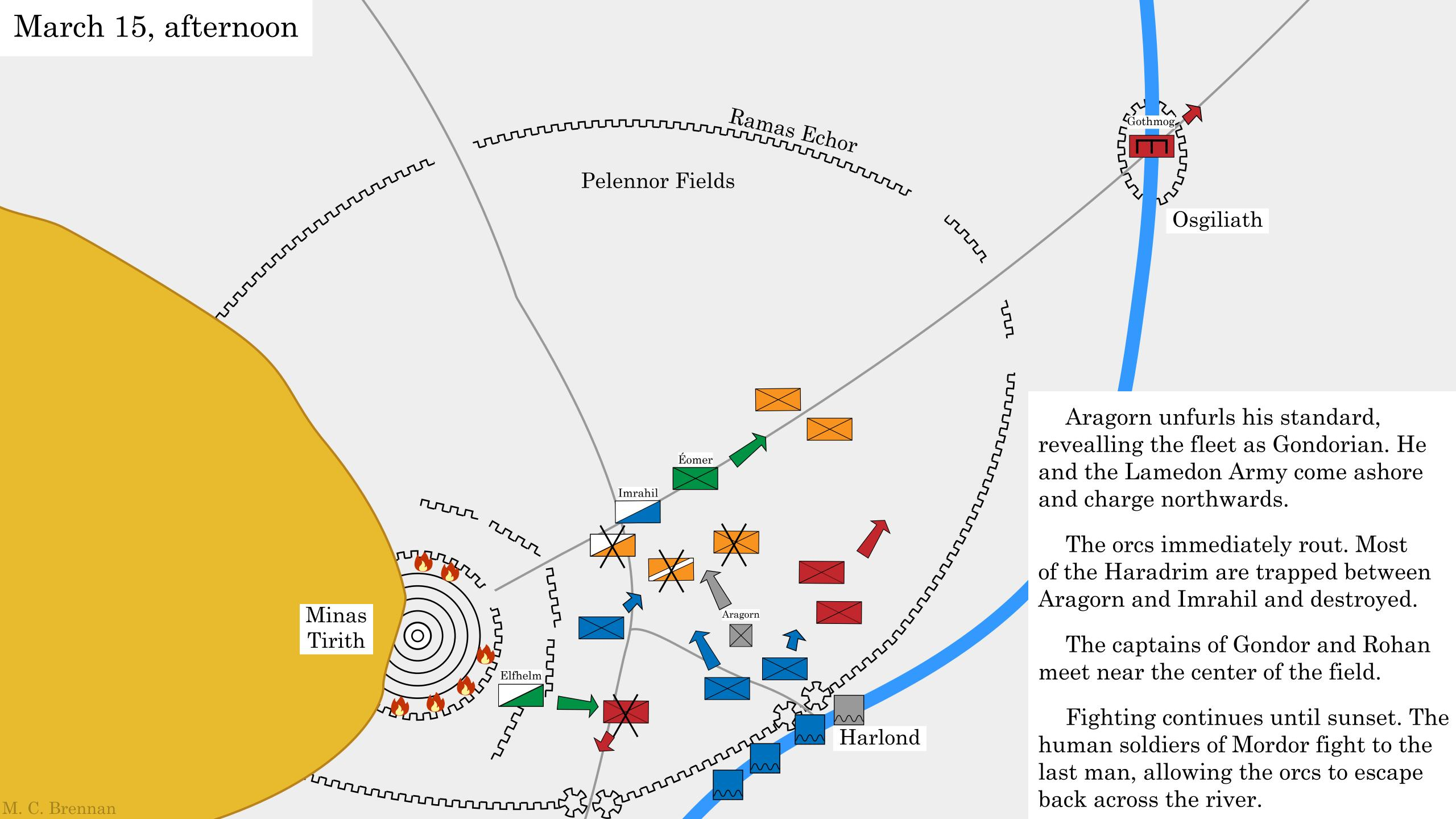


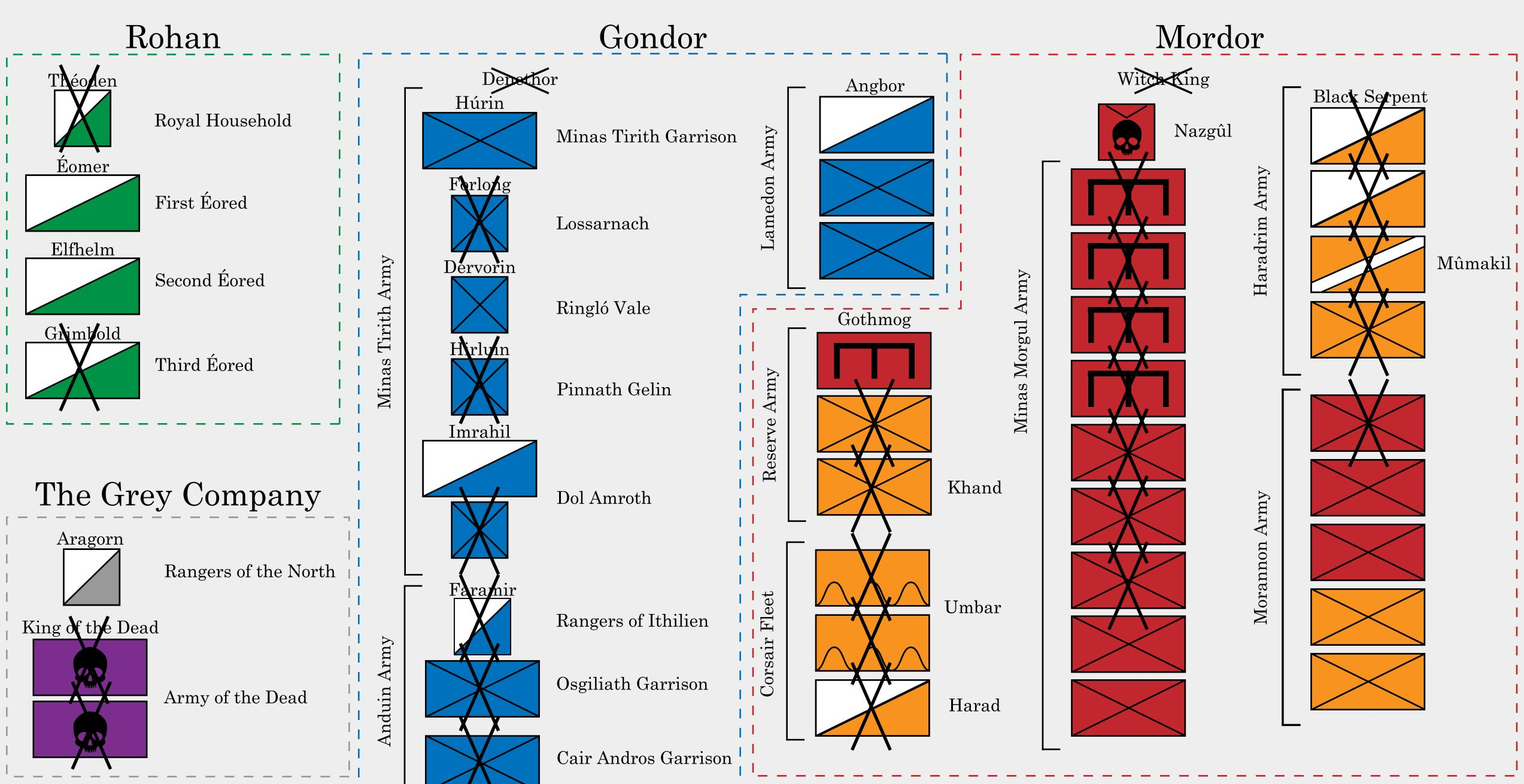


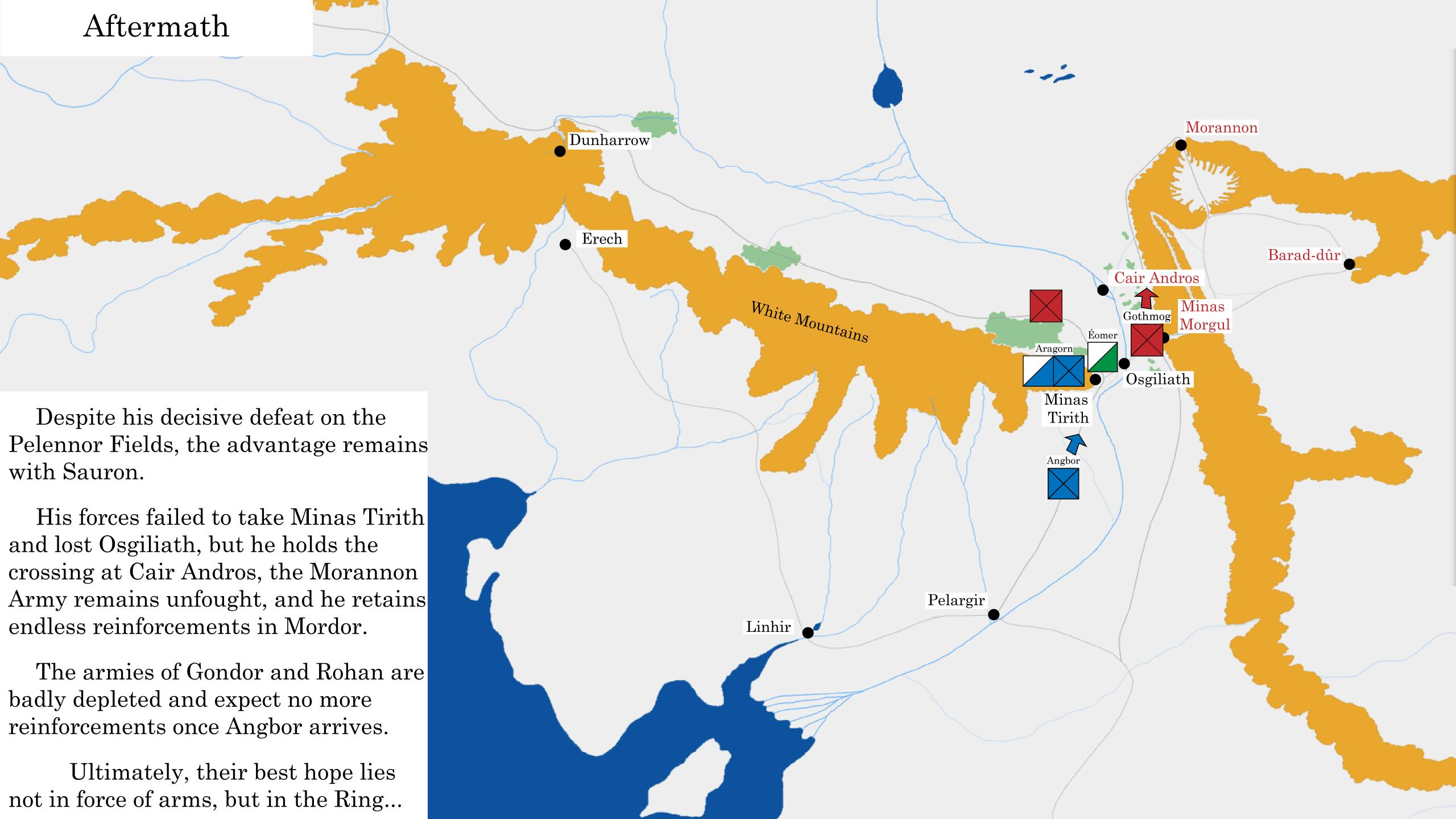




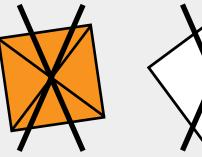







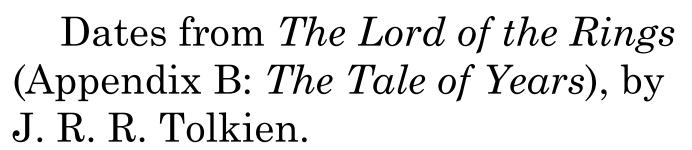


Credits









Large-scale maps from *Arda Maps* (arda-maps.org) by Curtis Mosters.

Inspired by The Seige of Gondor (acoup.blog/2019/05/10/) by Bret Devereaux.

I also looked at *Tolkien Gateway* (tolkiengateway.net/wiki/) a few times.









